# **FLEURIEU PENINSULA** SOUTH AUSTRALIA **ENCOUNTER BIKEWAY**





### **VICTOR HARBOR** TO GOOLWA COASTAL BIKEWAY 🚯

www.fleurieupeninsula.com.au www.tourismvictorharbor.com.au www.visitalexandrina.com





# Fleurieu Peninsula. South Australia.

#### VIOTOR HARBOR **MIDDLETON**

LEGEND: Bikeway (Shared Path)

The Bikeway is an on-road and shared trail that links the coastal city of Victor Harbor and the river port

town of Goolwa, via the coastal towns of Port Elliot and

The Bikeway can be used by cyclists, walkers, skaters,

Peninsula, approximately one hours drive from South

to offer the visitor: great options for accommodation,

and much more. Contact our local Visitor Information

Centres to obtain further information on the Bikeway

fantastic food and wine, surf beaches, bushwalking

Australia's capital city, Adelaide. The region has plenty

Middleton. The total distance of the bikeway is 30km.

However, a range of riding distances is available,

rollerbladers and is wheelchair accessible.

The trail is located on the beautiful Fleurieu

**VISITOR INFORMATION CENTRES** 

Goolwa 1300 GOOLWA (1300 466 592)

Telephone: (08) 8552 1417 Mon - Fri, 9am - 5.30 and

Sat 9am - 12 midday. Weekend hire can be arranged

Telephone: (08) 8168 9999 located at 111 Franklin

bike trails in SA visit www.bikesa.asn.au

to check when booking your accommodation.

Street, Adelaide opposite the Bus Station and is open

7 days a week. Bicycle Hire and more information on

Many accommodation operators and caravan parks

along the trail have bikes available to guests. Be sure

Victor Harbor (08) 8551 0777

or Freecall 1800 557 094

and what the area has to offer.

Victor Harbor Cycle & Skate

by calling during office hours.

**(b**)

**BIKE HIRE** 

**Bicycle SA** 

making it suitable for all ages and levels of fitness.

**WELCOME** 

Bikeway (Onroad)

Cockle Train

Main

Roads

#### +++ SHARING THE BIKEWAY

# Cyclists and

handcyclists: Please give way to other path users and use your bell when approaching others from behind.

### Two abreast & keeping to the left:

While it is legal to ride two abreast, please respect users and allow plenty of room for others to pass. Wherever possible keep to the left hand side of the pathway or road.

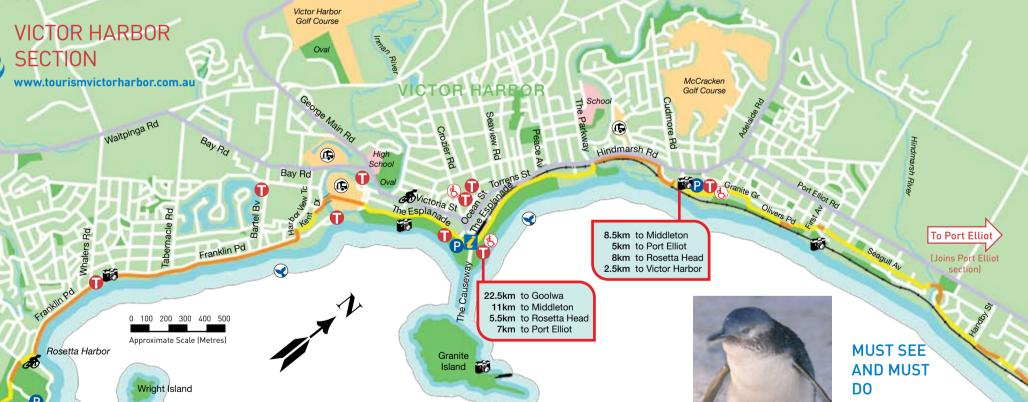
Helmets: All cyclists, including handcyclists, are required to wear a helmet that meets the approval of Standards Australia. Please ensure it is secured properly prior to setting off on your ride.

Pedestrians: Please keep to the left and be aware of safety in respect to other users of the pathway.

Water: Please ensure you carry adequate supplies of drinking water.

# **PROTECTING THE ENVIRONMENT**

- Respect the fragile dune systems by staying on designated pathways and boardwalks at all times.
- DO NOT disturb plants and animals.
- DO NOT leave any rubbish behind. Either place it in the bins provided or take it home with you.



GOOLV

ISLAND



Victor Harbor forms part of Encounter Bay, visited by Captain Crozier in HMS Victor in 1837. Rosetta Head or "The Bluff" offers spectacular views.

Victor Harbor, popular for its many facilities and aquatic activities during the summer period is now a fantastic area for whale watching during the winter months.

	LEGEND
	Onroad
	Shared Path
	Main Roads
++	Cockle Train
P	Car Park
Ū	Toilet
B	Disabled access
Ĩ	View, worth a pause
1	Information
õ	Bicycle hire / shop
	Caravan Park
$\bigcirc$	Whale calving site

G

#### **CATCH A RIDE ABOARD**

Why not ride one way and catch a ride on the historic Cockle Train? It is important to contact SteamRanger on 1300 655 991 prior to your ride to confirm availability for space for your bicycle and arrival time of the train. The train operates every Wednesday and Sunday as well as every day during SA school holidays.







## **FEEDBACK**

We would be delighted to hear of your Encounter Bikeway experience. Please email your comments, stories and photos to vic@ victor.sa.gov.au

• Walk or catch a 🌜 ride and relax on the Horse Drawn Tram across the 630m causeway to Granite Island Nature Park.

- Take a penguin tour. Granite Island is a declared sanctuary and home to a population of Little Penguins. Dusk eco tours depart daily. Call (08) 8552 7555 to book your penguin tour.
- Explore the SA Whale 🔥 Centre.
- Treat yourself for a meal at the many restaurants, cafés and hotels in Victor Harbor.



	LEGEND
_	Onroad
	Shared Path
	Main Roads
• • •	Cockle Train
Р	Car Park
Ū	Toilet
76	View, worth a pause
	Caravan Park
$\checkmark$	Whale calving site

0 100 200 300 400 500

Approximate Scale (Metres) Port Elliot was selected as an ocean port by Governor Young. During this period, the state's first railway between Goolwa and Port Elliot was opened. This railway was built to connect Goolwa's riverboats with the deep sea port at Horseshoe Bay. The site did not prove viable, with several ships being lost before the port was shifted to Victor Harbor.





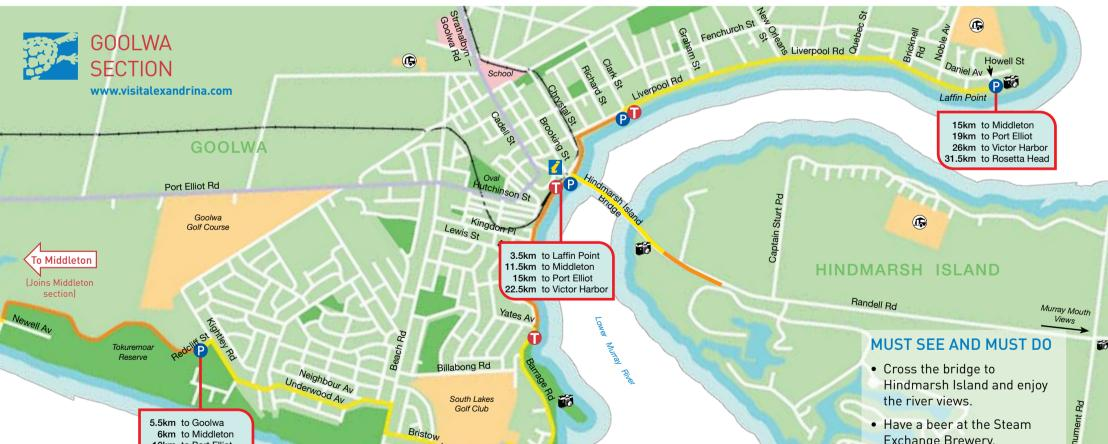






### **MUST SEE AND MUST DO**

- Coffee stops at Horseshoe Bay and in the Strand.
- Panoramic views from Freeman Knob.
- Whale watching at Basham Beach.
- Basham Beach Conservation Park.



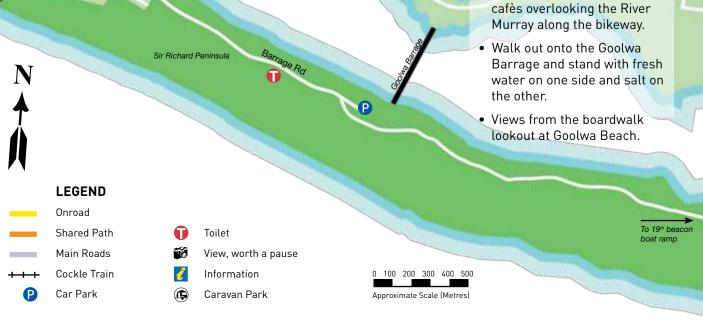
Smith Av

P

5.5km to Goolwa 6km to Middleton 10km to Port Elliot 17km to Victor Harbor

Tokuremoar Reserve is a significant Ramindjeri / Ngarrindjeri place between Goolwa Beach and Middleton. The 70 hectare site contains rare and endangered indigenous plants and bird species, including a coastal melaleuca forest with many trees hundreds of years old. This area is the last remaining remnant wetland eco-system in this region. Its protection and respect by you is extremely important.

The area around Goolwa and the lower Murray is rich in Aboriginal history and river heritage. The town name of Goolwa is derived from the local aboriginal word meaning elbow and refers to the sharp bend in the river between Hindmarsh Island and the township. Captain Charles Sturt discovered the mouth of the Murray in 1830 during his epic Murray River expedition.



Exchange Brewery.

Coffee & cake at one of the